Seminole County Proposed Charter Amendment






What is the County Charter & What Does it Do?

- The Florida State Constitution defines Charter and Non-Charter County:
- * A Charter County may enact ordinances that are enforceable on lands located within cities and within unincorporated areas
- * A Non-Charter County may enact ordinances however the ordinances may not be enforceable on lands within cities





How is the County Charter Amended?

Voter Referendum

July 27, 2004 - the Board authorized advertising for a public hearing for the proposed charter amendment

September 2, 2004 - the Board approved the ordinance authorizing the referendum vote

November 2, 2004 - the referendum ballot will be voted on by the citizens of Seminole County



The Charter has been amended twice in its 15 year history



How is the County Charter Amended?

On November 3, 2004 - If a majority of voters approve the amendment:

The Rural Boundary Map and Legal Description for Rural Area will be included in the Comprehensive Plan

The Board of County Commissioners may only remove property from the "Rural Area" by ordinance

Changes to future land use for <u>all</u> Rural Lands must be approved by the Board

Voter Referendum






Seminole County Comprehensive Plan

The Plan:

- Identifies the <u>vision</u> of the community
- Provides <u>guidelines</u> on how to attain that vision
- Adapts in response to the changing community visions and to changing issues.







What Do We Plan For?





Quality of Life



Services & Levels of Service



Seminole County Comprehensive Plan

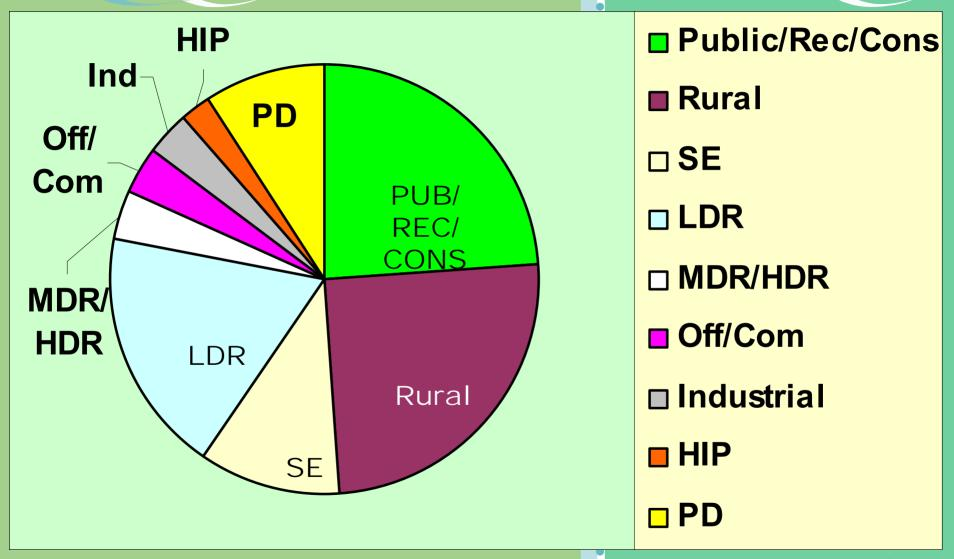
Vision 2020 - A Guide to the Journey Ahead

It is intended to encourage and enable the County to ensure a livable community by managing growth providing for facilities and services, protecting the environment and improving the quality of life.





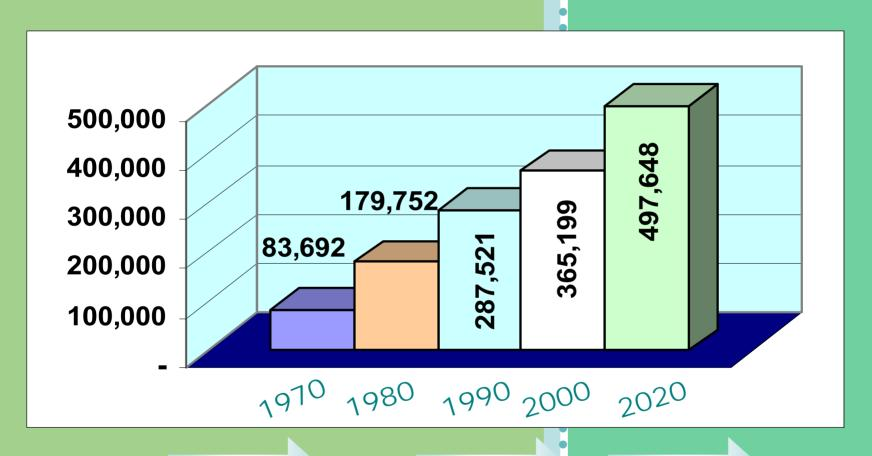
Land Use by Type - County Wide





Urban and Rural Development Patterns Lake ฟอแบอ Neking View **Urban** Area 1113 Geneva itur 97 Includes Cities Lake **Rural Area** Jesup Chuluota

Population Growth



Rural

Suburban

Urban



What Defines Urban and Rural Development?

Urban

Rural

Infrastructure -

Water, Sewer and Fire Protection

Transportation Corridors

Density -

Single Family, Apartments, Townhomes

Employment Centers & Shopping

Industrial Uses

Infrastructure -

Wells, Septic Systems

Limited Transportation Corridors - Local Traffic

Density -

Larger Lot Single Family

Limited Commercial

Farming, Pastures

Large Protected Environmental Tracts




Urban





Rural






Why is the Rural Area Important?

- •Allows for large lot rural residential use & agricultural use
- Provides a rural lifestyle to citizens
- Limits cost of public services
- Protects environmentally sensitive lands
- Creates opportunities for passive recreational facilities









How the County Protects the Rural Area

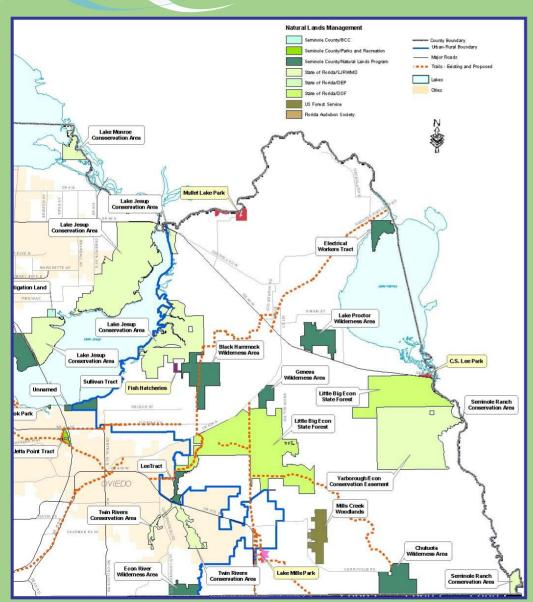
- Rural boundary
- Rural density land use
- Rural design standards
- Limitation of urban services
- Acquisition of environmentally sensitive lands
- Wilderness areas for recreational opportunities







Natural Lands

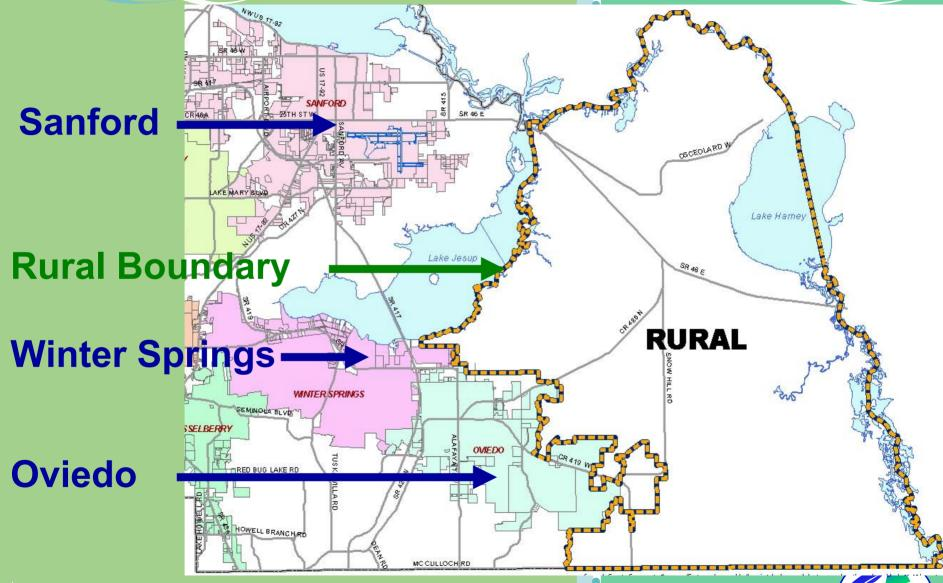


Approximately
13,300 acres of
environmentally
sensitive lands are
currently protected
in the rural area.



Vote on November 2, 2004!

Neighboring Cities



Pressures of Growth

Increased Density

Single Family

Apartments & Townhomes

Commercial Activity

Increased Need for Urban Services

Potable Water

Sewer

Fire and Police Protection

Transportation Corridors

Loss of Natural Spaces and Habitats









School Concerns

- The School Board relies on the Comprehensive Plan to predict & prepare for school age children
- Any change in the urban services boundary will create more demand for land and limit the School Board's ability to acquire additional sites
- If the development patterns change in the rural areas, the need for schools will escalate





What the Ballot will Say:

CHARTER AMENDMENT ESTABLISHING RURAL AREA AND PREEMPTING MUNICIPAL COMPREHENSIVE LAND USE AUTHORITY WITHIN RURAL AREA.

Shall the Home Rule Charter be amended to establish a Rural Boundary and create a "Rural Area" of the County, authorize future changes reducing the size of the "Rural Area" by County ordinance; provide that the Future Land Use Designations established in the Seminole County Comprehensive Plan shall apply to all lands, incorporated or unincorporated, within said "Rural Area", authorize implementing ordinances, and provide that the Charter and implementing ordinances supersede conflicting municipal ordinances.

Yes

No



A vote for the Proposed Charter Amendment will:


- •Establish the Rural Boundary and Rural Area in the Home Rule Charter
- Maintain Current Densities and Intensities in the Rural Area
- Create a System of Checks and Balances





A Vote for the Proposed Charter Amendment will:

- Promote Cooperation among
 Cities, School Board and Seminole
 County working together to
 manage growth
- Provide an additional level of review
- Maintain current process for amending the Rural Boundary – a majority vote of your County Commissioners at a public hearing





A Vote for the Proposed Charter Amendment:

- Will not take away any current property rights from property owners in the County or its seven cities
- Will not restrict the rights of any property owner to annex into any city





Remember to Vote on Tuesday, November 2, 2004



